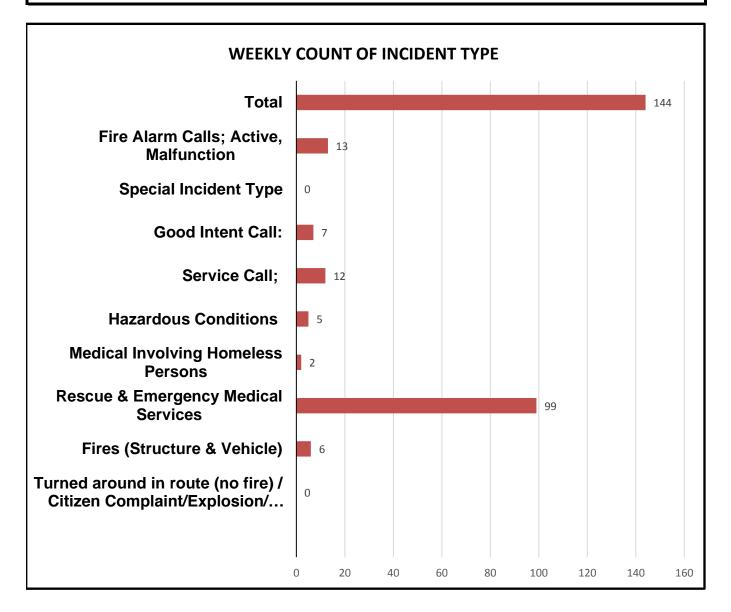
BILOXI FIRE DEPARTMENT INCIDENT SUMMARY REPORT FOR THE WEEK OF APR. 23-29, 2018	
Turned around in route (no fire) / Citizen Complaint/Explosion/ other	0
Fires (Structure & Vehicle)	6
Rescue & Emergency Medical Services	99
Medical Involving Homeless Persons	2
Hazardous Conditions	5
Service Call;	12
Good Intent Call:	7
Special Incident Type	0
Fire Alarm Calls; Active, Malfunction	13
Tota	<u>144</u>



Criminal Intelligence Unit T. (228) 702-3122 T. (228) 702-1276 T. (228) 702-3113 F. (228) 702-3179 ciu@biloxi.ms.us



Police Chief John B. Miller

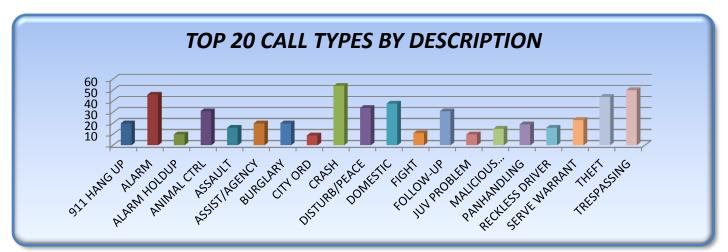
170 Porter Avenue Biloxi, Mississippi 39533 Office: 228.435.6100 Fax: 228.374.1922 www.biloxi.ms.us

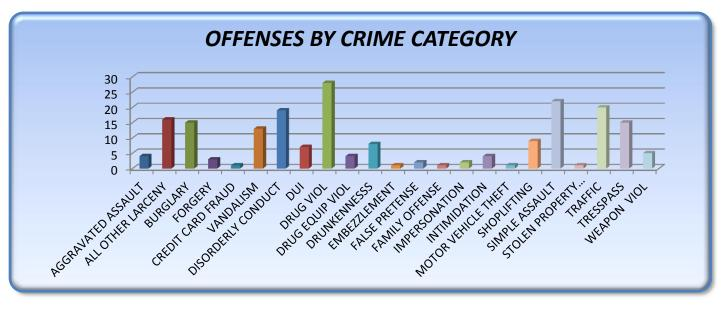
DATE: April 30, 2018

RE: Biloxi Police activity for Apr 23-29, 2018

TOTAL CALLS FOR SERVICE	1,984
TOTAL INCIDENT REPORTS (Case Numbers)	287
TOTAL OFFENSES (Violations/Reports)	224
TOTAL ARRESTS	164

Calls excluded from call type charts were: Checking Building – 51; Extra Patrol – 709; Suspicious Circumstances – 122; Traffic Stops – 207; and Walk & Talk – 81. Additional details may be viewed at http://www.crimemapping.com/map/ms/biloxi.







DATE: April 30, 2018 COMMUNITY DEVELOPMENT ACTIVITY REPORT FOR Apr. 23 - 30, 2018

Building permits issued	80
Construction Valuation of permits issued	\$1,187,500
Building inspections performed	108
Business licenses	4
Renewals	4
Charter Boats	
Peddler's licenses	
Certificates of occupancy issued	9
Code enforcement cases opened	172
Code enforcement cases resolved	159

Engineering Department Christy LeBatard, P.E. Director of Engineering



214-A Delauney Street P. O. Box 429 Biloxi, Mississippi 39533 Office: 228.435.6265 Fax: 228.435.6179 www.biloxi.ms.us

Engineering Department Weekly Update

April 30, 2018 (updates in bold)

Census Address Points - 200 out of 20760 left to assign

GRPC Call for Projects

- Woolmarket Road Sidewalk from Lorraine to Old Hwy 67
- Cedar Lake Bridge
- Lighted Crosswalk to MGM from downtown
- RR Crossing Project
- Ellzey Place Roadway
- Belle La Vie Parkway
- Back Bay Blvd. Extension (Pine St. Ext.)
- Medical Park Dr. Sidewalk
- Main Street

Cemetary Project – Met with Patrick Martino to determine scope of work, have contract ready for council approval

Pavement Assessment Project – Received preliminary report, have to review results for any comments

Hurricane Nate

- Lighthouse Pier Repairs Awarded to JE Borries \$140K on 4/24, waiting return of contract documents to issue NTP
- Ice Wharf, Coliseum and Oak St. Pier Repairs Awarded to JE Borries \$23K on 4/24, waiting return of contract documents to issue NTP

Projects

- Amtrak rail platform grant Continuing assisting Southern Rail Commission with grant application
- Bayview Avenue Boardwalk Waiting for cost estimate from Power Co to make a decision on how to address electrical.

- Belle La Vie Parkway Survey completed for Increment 1; Garner Russell & Associates working on surveying of Increment 2A, 2B & Technology Center
- Canaan Fishing Dock Improvements Wetlands mitigation contract amendment approved by council
- CSX Crossing Closure (MDOT Funded) Received MDOT approval of contract documents, will be on the May 1st council meeting
- CSX Crossing Closure (CDBG Funded) Have applied for the permit to survey on CSX ROW
- Dredging Finished Canaan & Point Cadet, working on Hiller Park; Received post hydrographic survey for Hiller, approx. 8 more load to remove; Mercedes next, should take 2.5 weeks; then to North Haven; should have Oak St. Pier Debris removal within 2 weeks
- East Biloxi Public Access & Living Shoreline Task D (South of Bridge to Small Craft) and Task E (North of Bridge to Palace); meeting this week to review plans then ready to bid
- East Biloxi Boardwalk (Small Craft to Kuhn St.) BMA performing structural analysis
- Ellzey Place II Lane Construction expected to be completed end of April or early May
- Ellzey Place III had 30% review meeting with Rumsey Engineering working on utility conflicts at Senior Center
- Fire Station No. 7 Value Engineering Complete; proceeding on with changes
- Fire Station No. 10 90% complete, Williams finalizing offsite utility work
- Howard Avenue Gulf Breeze Landscaping NTP 4/9/2018; Completion 10/6/2018; first phase demo work complete, working on installation of water line at Reynoir and Howard
- Jordan Subdivision (Old Hwy 67) Utility installation complete; installing roll over curb
- Keesler Gate Outside Parcel acquisition underway,
- Keesler Gate Inside Awarded to Necaise Brothers Const. \$4.8 million on 4/24, waiting return of contract documents to issue NTP

- Keesler Privatization Response to NM#3 sent overnight on Friday; expect final decision Oct – Dec 2018
- Popps Ferry Extension preparing maps & deeds for property acquisition; talking to Coliseum about contributing funds for project
- Pedestrian Crosswalk @ MGM Malouf Construction; Completion Date 12/30/2018; foundation work on south side proceeding
- Pedestrian Crosswalk @ Harbor Had status update meeting Tuesday March 27th 10 am with Dale Partners, project proceeding on with design
- Public Safety Center & Donal Snyder Center Roof Leaks Dale Partners doing assessment of buildings
- Popps Ferry Bridge Submarine Cable Additional funding was approved, waiting for MDOT approval to award the project
- Popps Ferry Bridge & Approaches pending EA approval
- Popps Ferry Causeway Construction continuing, completion date 4/30/2018; pending change order for 30 weather days
- **Post Office Build-out** Project ready to bid
- Rock Creek Subdivision Phase III contractor finishing punchlist, working toward final plat approval; contractor working on re-grading some of the properties along Sage Road to drain toward street instead of toward existing homes in rear, met with residents to look at drainage issue
- Saenger Theater Exterior repair design underway
- Smith Subdivision (north corner of Woolmarket Rd. & Old Hwy 67) Saunders Const. has done clearing & grubbing but no other work; no start date at this time
- West Biloxi Boardwalk CM Combs; NTP 1/22/2018; completion 7/16/2018; currently 30% complete
- Woolmarket Master Plan Final plan expected 2nd week in May
- Woolmarket Rd. East Drainage met with Corps of Engineers and DMR; going to have to minimize impact to wetlands
- Woolmarket Rd. East (Larkin) water line DNA Underground; NTP 4/23/18; completion date 2/17/2019;